

# local development plan proposals map

#### EAST LOTHIAN LOCAL DEVELOPMENT PLAN 2018

#### PROPOSALS MAP

Adopted by resolution of East Lothian Council on

#### **DDMMYYYY**

The Ordnance Survey mapping included within this publication is provided by East Lothian Council under licence from

the Ordnance Survey in order to fulfil its public function as planning authority. Persons viewing this mapping should contact

Ordnance Survey Copyright for advice where they wish to licence Ordnance Survey mapping for their own use.

All maps are reproduced from the Ordnance Survey with the permission of the Controller of Her Majesty's

Stationary Office, Crown Copyright 2018. Unauthorised reproduction of the maps in this local plan infringes Crown Copyright.

#### **Key To Proposals Map**



Gardens and Designed Landscapes



Waste Sites



DC8 Countryside Around Towns



**Transport Safeguard** 



Mixed Use Proposal



**Education Proposal** 



Housing Proposal



**Employment Proposal** 



EGT1



EMP1



EMP2



HSC<sub>2</sub>



HOU1



MH16



OS<sub>1</sub>



SECF1



RCA1



DC1 Countryside



DC7 Green Belt



**Town Centre** 



**Local Centre** 



Airport Consultation Zone



**Torness Consultation Zone** 



Pipeline Infrastructure



**CH5 Battlefield Sites** 



CH8 Cultural Heritage



**CH2 Conservation Areas** 



T3 Active Travel Corridor



SLA Local Plan



Mineral Safeguard



Local Geodiversity Sites



Aberlady Nature Reserve



John Muir Country Park



Local Biodiversity Sites



RAMSAR NH1



Geological Conservation Revlew Sites NH2



Special Protection Areas NH2



SSSI NH2 & NH3



#### **Key to using the Proposals Map**

This proposals map forms part of the Local Development Plan 2018. It consists of a number of inset maps which must be read together to identify the relevant policy designations and proposals for any area within East Lothian.

Some of these inset maps have been produced at the East Lothian scale and identify policy designations that are best shown at that East Lothian wide scale. These include:

Map 1: International and	RAMSAR Sites
National Natural Heritage	<ul> <li>Special Protection Areas</li> </ul>
Designations: -(Also as A1	<ul> <li>Sites of Special Scientific Interest</li> </ul>
map)	<ul> <li>Geological Conservation Review Sites</li> </ul>
Map 2: Local Natural Heritage	Biodoversity Sites
Designations: -(Also as A1	Geodiversity Sites
map)	<ul> <li>John Muir Country Park</li> </ul>
	<ul> <li>Aberlady Bay Nature Reserve</li> </ul>
Map 3: Landscape	The Cuntryside
Designations & Infrastructure	<ul> <li>Gardens and Designed Landscapes</li> </ul>
Designations:-(Also as A1	<ul> <li>Battlefields</li> </ul>
map)	<ul> <li>Greenbelt</li> </ul>
	<ul> <li>Countryside Around Towns</li> </ul>
	<ul> <li>Pipeline Consultation Zones</li> </ul>
	<ul> <li>Torness Consultation Zone</li> </ul>
	<ul> <li>Torness Power Station</li> </ul>
	<ul> <li>Land at Former Cockenzie Power Station</li> </ul>
	<ul> <li>Edinburgh Airport Safeguarding Zone</li> </ul>
	<ul> <li>Segregated Active Travel Corridor</li> </ul>
	<ul> <li>The indicative line of the proposed 4 track</li> </ul>
	section of the East Coast Main Line
	Transport Safeguard
Map 4: Further Landscape	The Coast
Designations:-(Also as A1	Special Landscape Areas
map)	

The remaining inset maps have been produced at settlement scale and identify the relevant policies and proposals that apply within each of the settlements of East Lothian. Other than for the greenbelt, countryside around towns and the countryside, the policy designations shown on the East Lothian wide inset maps will not be repeated at the settlement inset map level. Therefore for completeness the settlement inset maps must be read in conjunction with the relevant parts of each of the East Lothian wide inset maps that relate to the settlement in question. For ease of reference these settlement maps are listed in alphabetical order:

Settlement	Inset Map
Musselburgh & Wallyford	Inset Map 5 (also printed as A2 map)
Prestonpans, Port Seton and Cockenzie	Inset Map 6 (also printed as A2 map)
Tranent	Inset Map 7 (also printed as A2 map)
Haddington	Inset Map 8 (also printed as A2 map)
Dunbar, Belhaven and West Barns	Inset Map 9 (also printed as A2 map)
North Berwick	Inset Map 10 (also printed as A2 map)
Blindwells	Inset Map 11 (also printed as A3 map)
East Linton	Inset Map 12 (also printed as A3 map)
Gifford	Inset Map 13 (also printed as A3 map)
Gullane	Inset Map 14 (also printed as A3 map)
Longniddry and Seton Mains	Inset Map 15 (also printed as A3 map)
Ormiston	Inset Map 16 (also printed as A3 map)
Pencaitland	Inset Map 17 (also printed as A3 map)
Stenton	Inset Map 18 (also printed as A3 map)
Aberlady	Inset Map 19
Athelstaneford	Inset Map 20
Bolton	Inset Map 21
Dirleton	Inset Map 22
Drem	Inset Map 23
East Saltoun	Inset Map 24
Elphinstone	Inset Map 25
Garvald	Inset Map 26
Gladsmuir	Inset Map 27
Glenkinchie	Inset Map 28
Humbie	Inset Map 29

Innerwick	Inset Map 30
Kingston	Inset Map 31
Macmerry	Inset Map 32
New Winton	Inset Map 33
Oldhamstocks	Inset Map 34
Spott	Inset Map 35
Tyningham	Inset Map 36
Whitecraig	Inset Map 37
Whitekirk	Inset Map 38

In addition maps that depict specific policy designations that are not within a settlement and are not on the East Lothian wide maps have been produced. These include:

Tourism:	
Policy Tour 1 - Archerfield	Inset Map 39

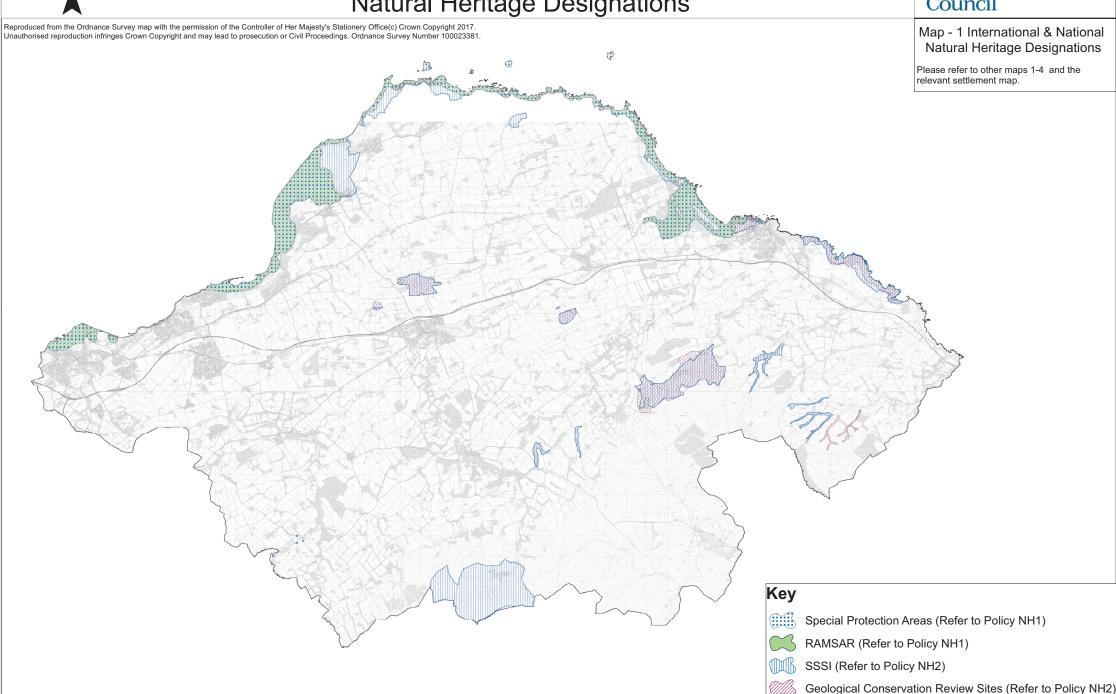
Minerals Safeguards:	
Longyester Sand & Gravel Quarry	Inset Map 40
Skateraw Sand & Gravel Oxwellmains	Inset Map 41
Limestone Quarry	
Bangley Hard Rock Quarry	Inset Map 42
Markle Mains Hard Rock Quarry	Inset Map 43

Wind Energy:	
Spatial Framework Plan for Wind Farms	Inset Map 44 (also printed as A1 map)
including Areas of Strategic Capacity	
Locational Guide for Smaller Scale Wind	Inset Map 45 (also printed as A1 map)
Energy Proposals	



Map - 1 International & National Natural Heritage Designations

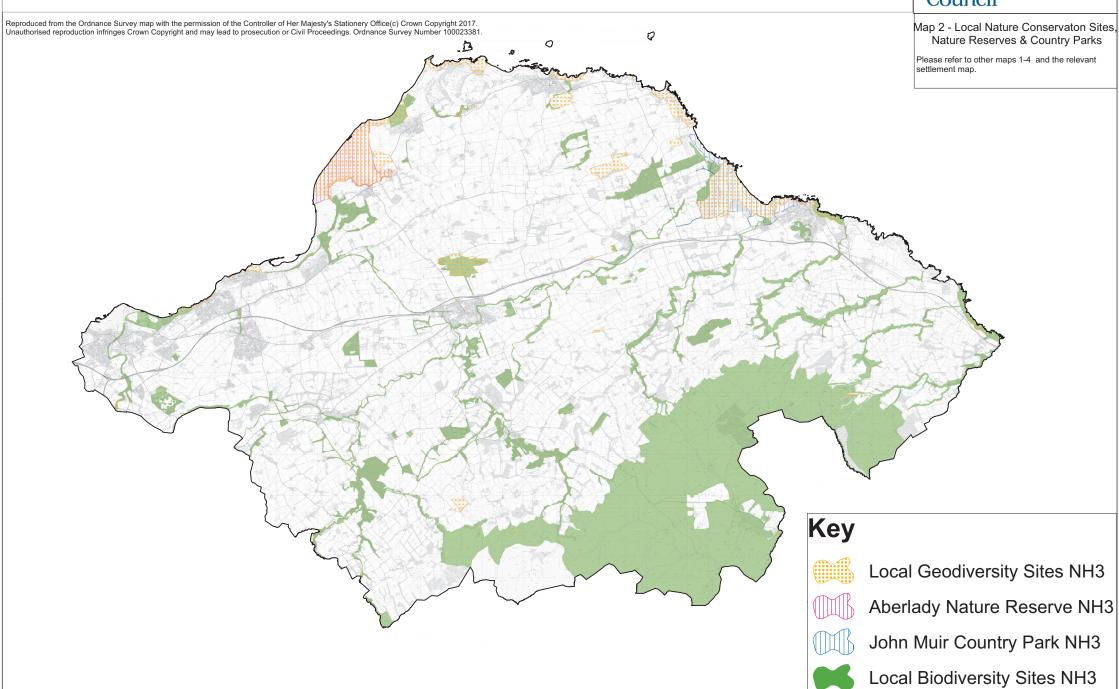






Map 2 - Local Nature Conservaton Sites, Nature Reserves & Country Parks



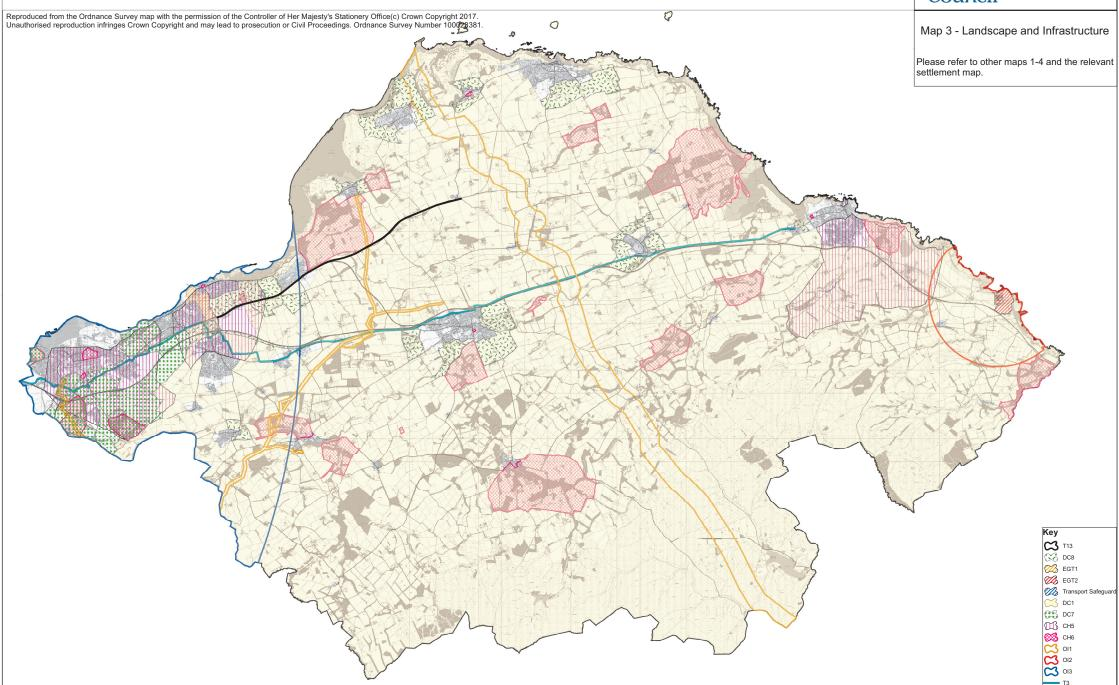


# N

# **East Lothian Local Development Plan**

Map 3 - Landscape and Infrastructure







Reproduced from the Ordnance Survey map with the permission of the Controller of Her Majesty's Stationery Office(c) Crown Copyright 2017. Unauthorised reproduction infringes Crown Copyright and may lead to prosecution or Civil Proceedings. Ordnance Survey Number 100023381

Map 4 - Coastal Categorisation and Special Landscape Areas



Map 4 - Coastal Categorisation and Special Landscape Areas

Please refer to other maps 1-4 and the relevant settlement map.

> DC6 Constrained DC6 Developed DC6 Unspoilt

DC9 Special Landscape Areas

Lowland Plains 15 Traprain and Tyne Valley

16 Whitekirk and Balgone Outcrops

17 Garden County Farmlan

21 Clerkington and Tyne Wal

26 North Berwick to Seton Sands Coast

18 Ormiston Yew and Fountainhall 19 North Berwick Law

20 Linplum

23 Winton Walks 24 Kingston

25 Morham Coastal Margins

27 Belhaven Bay

Coast

Coast 31 Fisherrow Sands 32 Prestonpans Coast

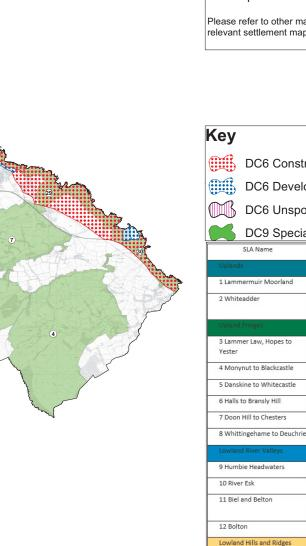
13 Garleton Hills

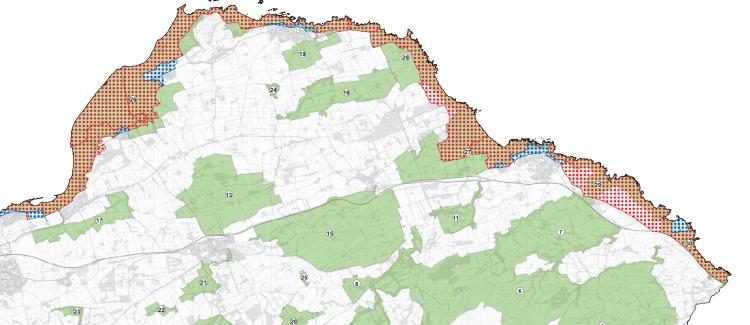
14 Elphinstone Ridge

28 Tantallon Coast

29 Dunbar to Barns Ness

30 Thortonloch to Dunglass

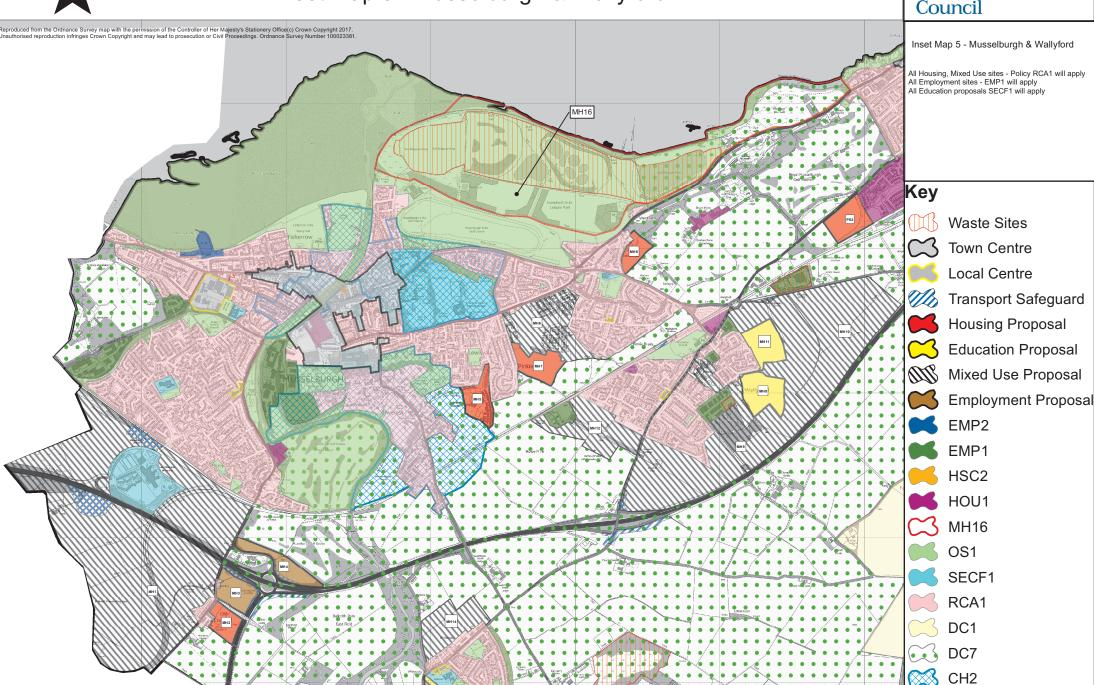






Inset Map 5 - Musselburgh & Wallyford







Inset Map 6 - Prestonpans, Port Seton & Cockenzie



Inset Map 6 - Prestonpans, Port Seton & Cockenzie

All Housing, Mixed Use sites - Policy RCA1

All Education proposals SECF1 will apply

